



European Territorial Scenarios and Visions 2050 Open Day Workshop on 14 October 2015

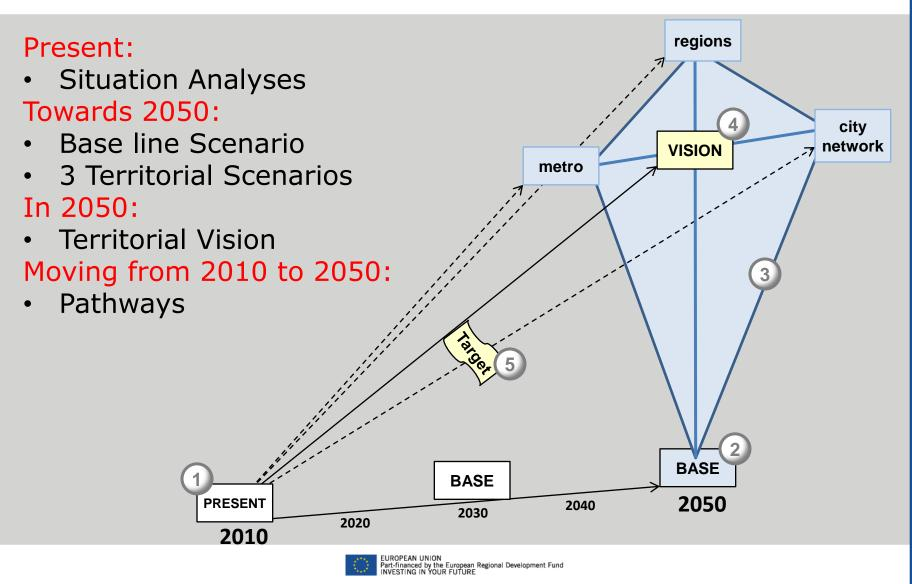
ESPON Evidence: Territorial Scenarios and Vision 2050







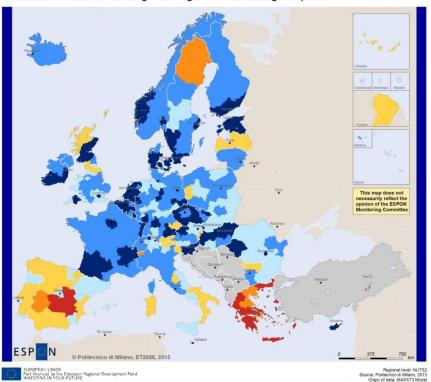
Building Scenarios and a Vision





Baseline Scenario towards 2030

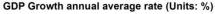
GDP Growth 2010 - 2030 (Baseline) Measured as annual average GDP growth rate along the period



Continuing the policy mix of today:

Economic growth and growing regional disparities

- GDP p.a. 1,89%
- 44 regions below 1% growth

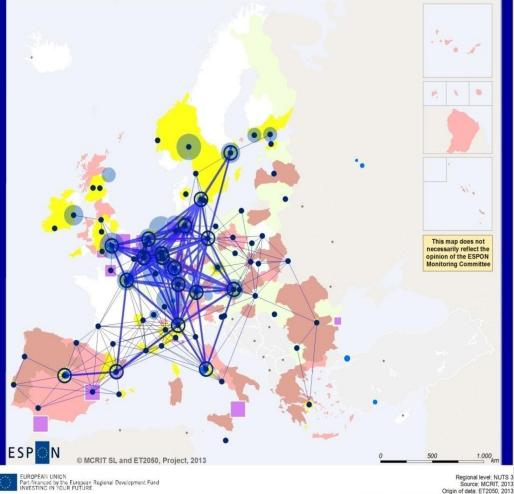


Results obtained by MASST3 forecast model





Territorial Scenario A: Promotion of Metropolises



Promotion and networking of European metropolises towards 2050

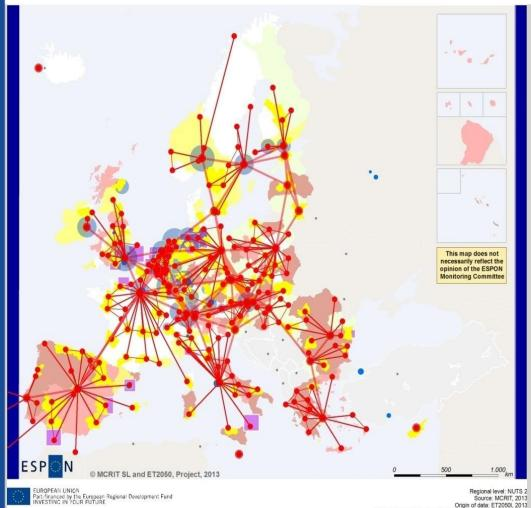
- Europe 2020 strategy and global competitiveness
- Largest metropolitan regions of global importance.
- Connectivity to international networks and agglomeration economies
- Investment in 76 Metropolitan European Growth Areas (MEGAs): High-level R&D; long-distance infrastructure networks and global gateways); integrated transnational zones.



C EuroGeographics Association for administrative boundarie



Territorial Scenario B: Promotion of Second Tier Cities



Promotion and networking of cities towards 2050:

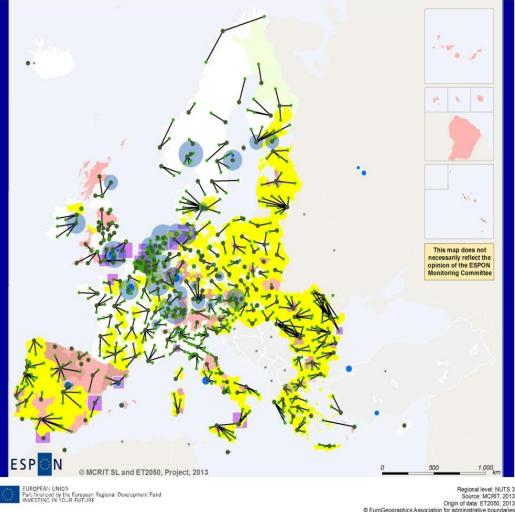
- *Europe 2020 strategy* with *TA 2020*
- National and major regional capitals.
- Balanced polycentric urban systems at macro-regional and national scale.
- Investments in 261 cities of European or national significance: Cohesion and Structural Funds mostly targeting cities; urban investments in renewal/reurbanisation, R&D, and regional/inter-regional transport networks.



© EuroGeographics Association for administrative bounda



Territorial Scenario C: Promotion of Smaller Cities and less developed Regions



Promotion of small-medium cities and less developed regions towards 2050:

- Europe 2020 strategy and TA 2020.
- Small- and medium-sized cities as centers of resilient regions.
- Social and economic balance at the regional level; placebased approach.
- Investments: Cohesion and Structural Funds mostly targeting rural less developed areas; local and regional transport networks
- Decentralisation to localregional level





Comparing territorial scenario A, B and C Towards 2030, scenario B is the most expansionary in terms of GDP.

- →Baseline: + 1,9%
 →Scenario A: + 2,2%
 →Scenario B: + 2,3%
 →Scenario C: + 1,8%
- Highest levels of territorial cohesion and competitiveness.
- Regional divergence is only marginally reduced.

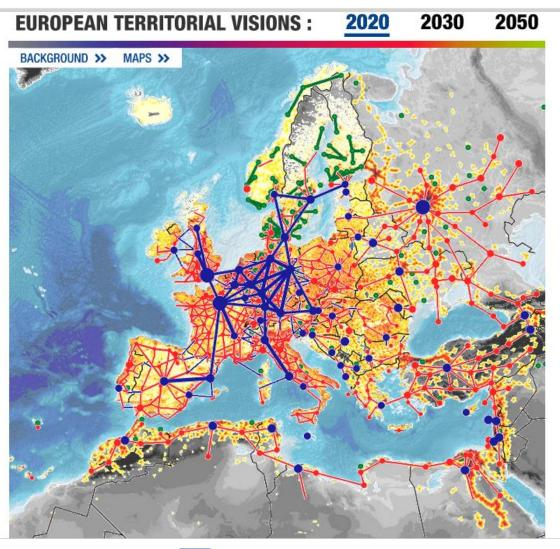
Towards 2050, European economic growth is not significantly affected by the promotion of any of the 3 territorial scenarios

- A polycentric and balanced European territory a possible option for a long-term territorial vision.
- Evolutionary process gradually unleashing growth potential for cities and regions deliver highest overall econonic growth with less environmental impact, transport and energy demand.





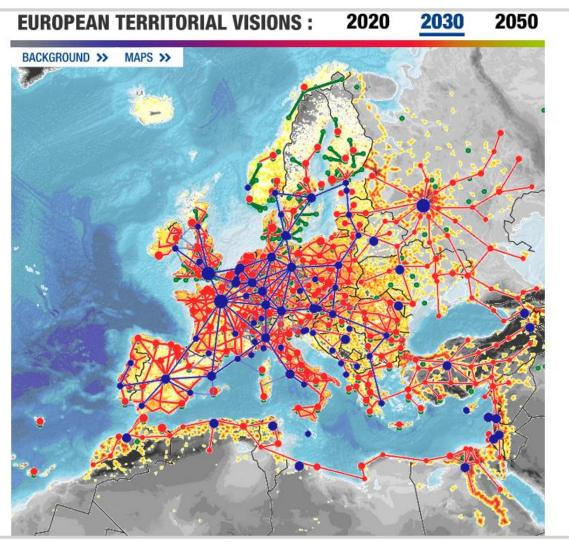
Towards a European Territorial Vision - 2020







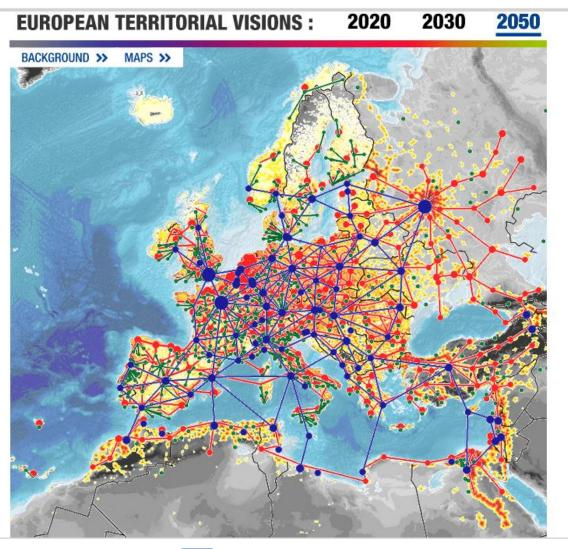
Towards a European Territorial Vision - 2030







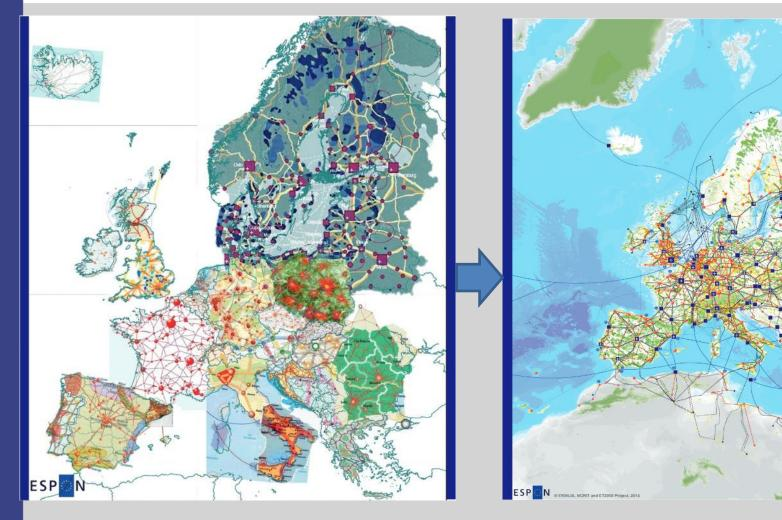
Towards a European Territorial Vision - 2050







From fragmented to an integrated Vision







A European Territorial Vision 2050

Making Europe Open and Polycentric

Open:

- Connecting Europe globally
- Promoting co-development with Neighbourhood regions

Polycentric:


- Unleashing regional diversity and endogenous development as a mean to reduce regional disparities
- Supporting a balanced urban structure
- Sustainable management of resources





ESPON Documents with More Information

<section-header><section-header><section-header><section-header><section-header><section-header>



Thank you for your attention **Inspire policy making by territorial evidence** www.espon.eu

